
Truckee Meadows Trails Plan





#### Sustainable Connecting "System" Trails

# Visionary

#### Mike Kazmeirski





# Collaboration



# History

#### Formalize

- Leadership team sets 1<sup>st</sup> agenda
- Informal Group formalizes
- Funding

#### **Action Plan**

- Mission/Vision/ Project Need
- What are next steps






## Agency Support

Federal Blessings City/County



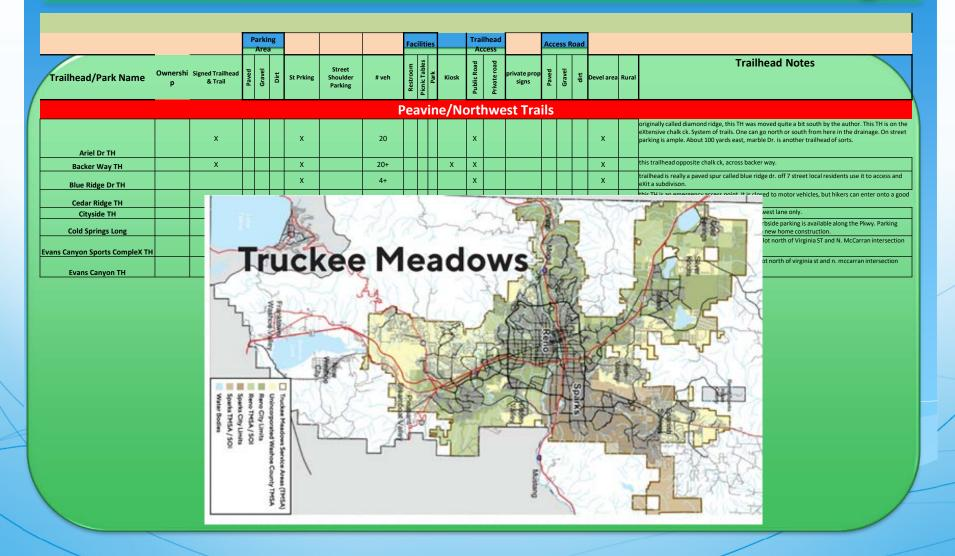








## Trail/Trailhead Inventory



## **Trail Evaluations**

#### **Trail Survey Sheet**

Trail Name:		
Date of Survey:		-
Trailhead Name:		
		Check All
		That Apply:
	Trailhead Info	
	Signed Trailhead & Trail	
	Paved parking lot	
	Gravel Parking lot	
	Dirt Parking Lot	
	St Prking	
	Street Shoulder Parking	
	# veh	
	Restroom	
	Picnic Tables	
	Established Park	
	Kiosk	
	Paved Entrance Road	
	Gravel Entrance Road	
	Dirt Entrance Road	
	Urban setting	
	Rural setting	

Trail Characteristics:	Definition:	Check All That Apply:
User Group		
Multi-Use	Non-motorized	
Restricted Use	Mountain bike only or no equestrian	
Motorized	Designated motorized vehicle use	

#### Trail Designation

trait 2 congristeriori		
Class III-Single Track	Soft trail	
Class IV-Dirt Road	Soft road	
Urban Multi-Use Trail	"Green Book"	
Paved Concrete	Hard trail	

#### State of Maintenance

Excellent	No maintenance needed	
Good	Minimal maintenance needed	
Fair	Maintenance needed: possible re-route or rehab	
Very Poor	Recommend closure	



# **Pre-Scoping**

### **Public Workshops**

- Stakeholders
- Public

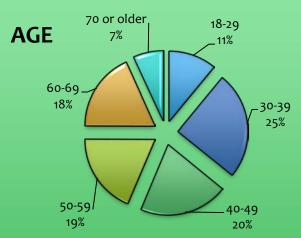
Website Surveys



### Desire Lines

# Trail User Survey

### 425 + Completed

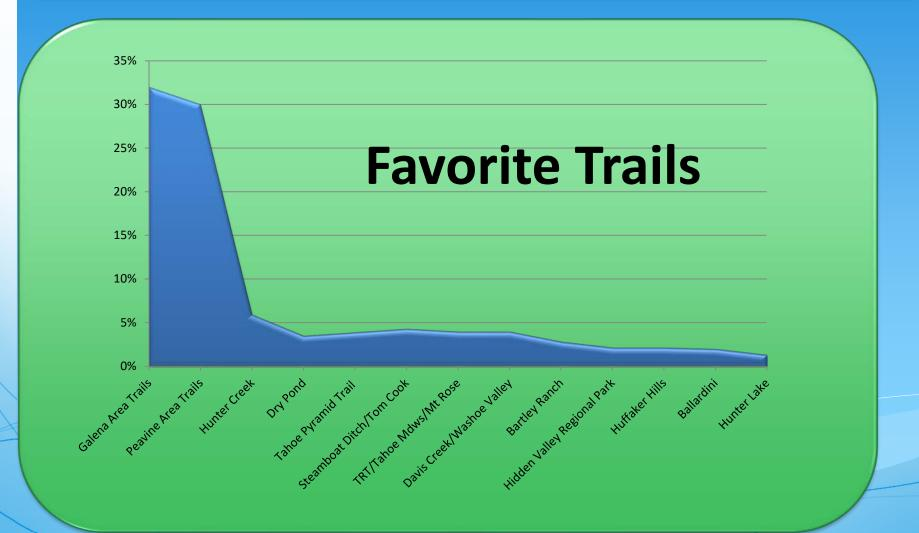


#### % Use of TM Trails



### **Trail User Profile**

# Trail User Survey

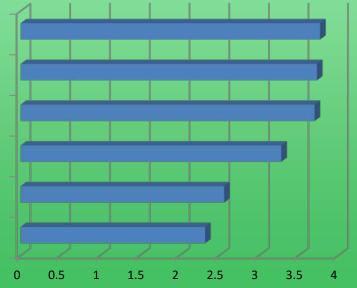


## **Trail Satisfaction**

Please rank the top 5 items in trail satisfaction that you feel are essential and are an important measure of a good trail experience for all users.

#### **Satisfaction Ranking Average**

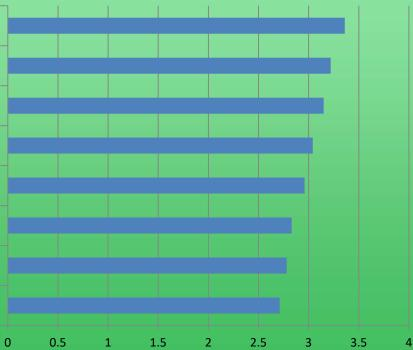
Cleaning up Pet Waste Trail Amenities Courtesy of Trail Users Trail Safety Trail Maintenance Number of Trails



# Trail User Survey

Please rank the top 5 items in trail characteristics that you feel are essential and are an important measure of a good trail experience for all users.

Restricted Trail Use Directional Signs Quality of Maintenance Looped Trails Scenery Length of Trail Trail Difficulty Access to Nature



# Trail Data



#### **Social Trails** Storey County 4 BLM 7 Reno 16 Sparks 1 **USFS** 12 WashoeCounty 13 53 **System Paths** BLM 3 Reno 48 **RTC Washoe** 1 Sparks 46 **WashoeCounty** 15 113 **System Trails** BLM 23 Reno 14 Sparks 6 State Park 1 Truckee Meadows Water Authority 1 USFS 137 **WashoeCounty** 70 252 **Grand Total** 418 Miles

# **Existing** Plans







575K Value Truckee Meadows Trails

Non Public funded financial support Hundreds of volunteer hours Truckee Meadows Regional Planning **Agency Active Support** Great Basin Institute Support 21/2 Yrs Work ✤ 100% support from the land management agencies

1<sup>st</sup> Steps

- Formalizing TMT Working Group
- Funding Support for a TMT Trail Liaison

### **Citizen Committees**

- Parks & Rec
- Planning Commission
- Federal Advisory Committees

#### **Governing Bodies**

- Support for Masterplan changes
- Funding Support for a TMT Trail Liaison

**Planning Agencies** 

 Adoption into the Master Plans/Code

#### Land Management Agencies

- WC/Reno/Sparks/USFS/BLM/ Tribe
- TMT Action Plan implemented as opportunities become available and schedule developed
- EA's, Budgets, advance programing, workload concerns, federal priorities

### **Park Commission**

- Support the TMT mission to find funding opportunities
- Resolution to Implement the TMT Plan- when we come back with the 1<sup>st</sup> DRAFT.

